

-526/US=17 Interchange

Connector A

Johns Island

Maybank Highway

526

I-526 Proposed Plan

Savannah Highway

Stono River

Maybank Highway

I-526

State Hwy 171 intersection

James Island



Harborview Road

Ashley River

ST SLOP

Mar .

un there



ConnectorB

I-526 US Highway 17 (Savannah Highway) and SC Highway 7 (Sam Rittenberg Boulevard)

-526

1.

US Highway 17

SC Highway 7

Mil.

West Ashley Greenway

SC Highway 7



Skylank

US Highway 17

I-526 West Ashley Greenway

1-526

I Shoke Lane

Clayton Drive

West Ashley Greenway

MARK CLARK

Copressway

Air Harbor

Piper Drive

INTERSTATE SOUTH CAROLINA 526 West Ashley Greenway

PALIDSTON DHILE

Oakland

Elementary

Stone Creek

The Savannah

-

I-526 East Shore Lane and Arlington Drive

-526

-

Loun blacker

Battery Haig

Stone Creek

Clayton Drive

South Shore Drive





ir Harbor

I-526 South Shore Drive

I-526

Stono River

Piper Drive

South Shore Drive

MARK CLARK

14919

INTERSTATE SOUTH CAROLINA 526 **Battery Haig**

-

- - - - - - - - -

South Shore Drive

Headquarters Plantation

I-526 West Ashley to Stono River

1326

South Shore Drive

Battery Haig

-

Leven blacker

and sectors

Stono River



I-526 Headquarters Plantation and Rushland Landing

-526

Mil

Louis blacker



Headquarters Plantation

Rushland Landing

Rushland Landing Road

Stono River



I-526 Connector Road A

-526

in a crun blacker

Headquarters Plantation

Connector A



I-526 SC Highway 700 (Maybank Highway)

Connector B

Johns Island

Maybank Highway

The Preserve at Fenwick Plantation

-

countlanter

and sectors

John Fennick Lane



Maybank Highway



I-526

Johns Island

Connector B



Stono River

I-526 Johns Island to Stono River

1-526

-

Low Blacker

Johns Island



I-526 Johns Island to Stono River

1-526

Mer

James Island

То

Stono River

Johns Island



James Island

I-526 Stono River to James Island

Mil

Terahoot Lat

526

James Island County Park



I-526 Terrabrook Lane and James Island County Park

1-526

James Island County Park

-

-un black-



17

James Island County Park and Riverland Drive

CCPRC adquarters

526

1.

I-526

Riverland Drive

Cherry L

Lowcountry

Semior Center

James Island County Park

-



Terradicook Carlo

I-526 <u>Riverland</u> Drive

1-526

1.....

CPRC

uarters

Riverland Drive

Riverland Drive

-

Low Blacker

Lowcountry Senior Center



Riley Road



I-526 Riley Road and Up on the Hill Road

I-526

1 (17)

Riley Road

Riley Pointe

Up on the Hill Road

-

-un that-

central Party Road Regatta on James Island







11 11 11

US Post Office

Ellis Oaks

Folly Road

Cafe Dullin Pool

Harris Teeter

Up on the Hill Road

-

...... the

Regatta on James Island

Central Park Road

and and a second

I-526



I-526 SC Highway 171 (Folly Road)

James Island Connecto

111-1

I-526

A CARLEND

The Peninsula

Daniel Ellis Drive

- Mile

+ black

Ellis Oaks

Ellis Oak Drive

Colonial Grand at Quarterdec Apartments

Central Parlenond US Post Office

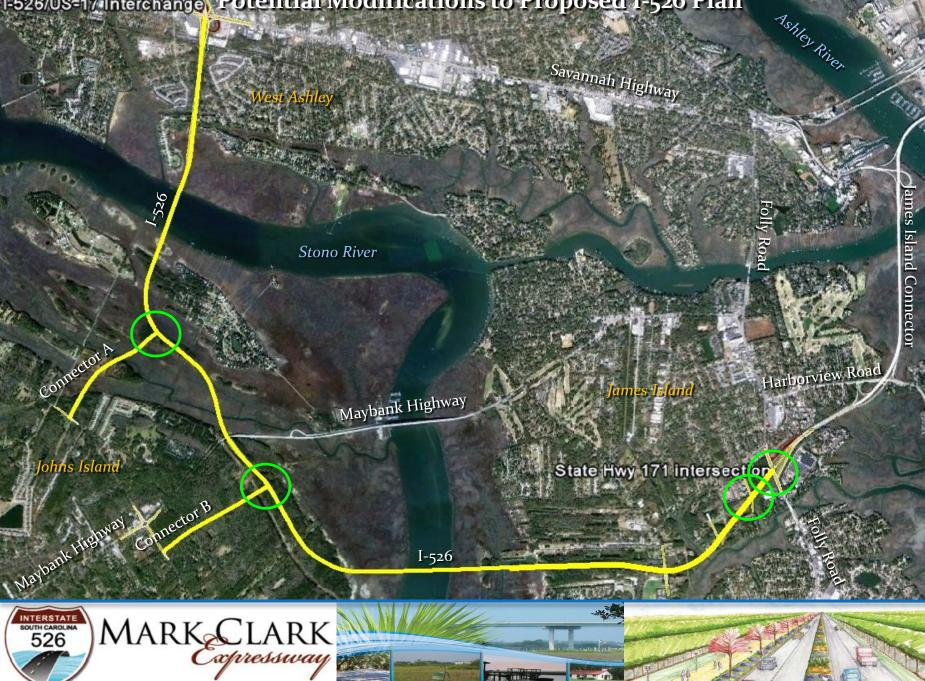


Proposed I-526 Plan:

- * Shows greater ability to reduce congestion on existing roads.
- * The least expensive of all alternatives presented.
- Provides bicycle and pedestrian facilities.
- Provides enhancements and additional/improved access to the James Island County Park and West Ashley Greenway.
- * Has the lowest number of relocations and noise impacts.
- * Increase in safety on existing roads is higher.
- * Will not impact any schools, churches, cemeteries or threatened or endangered species.



I-526/US-17 Interchanger Potential Modifications to Proposed I-526 Plan



-

What are the impacts if we design the entire project for more than 45 mph?

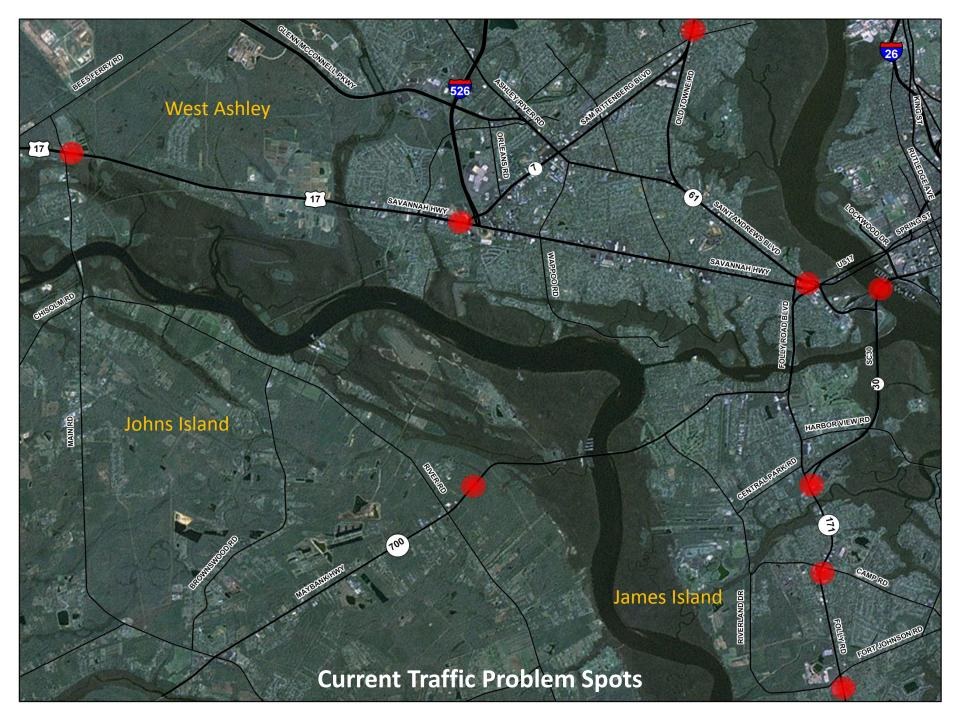
- Cost increase of \$100 million plus
- 200' right-of-way versus 300' right-of-way
- Additional environmental impacts
- More relocations of homes

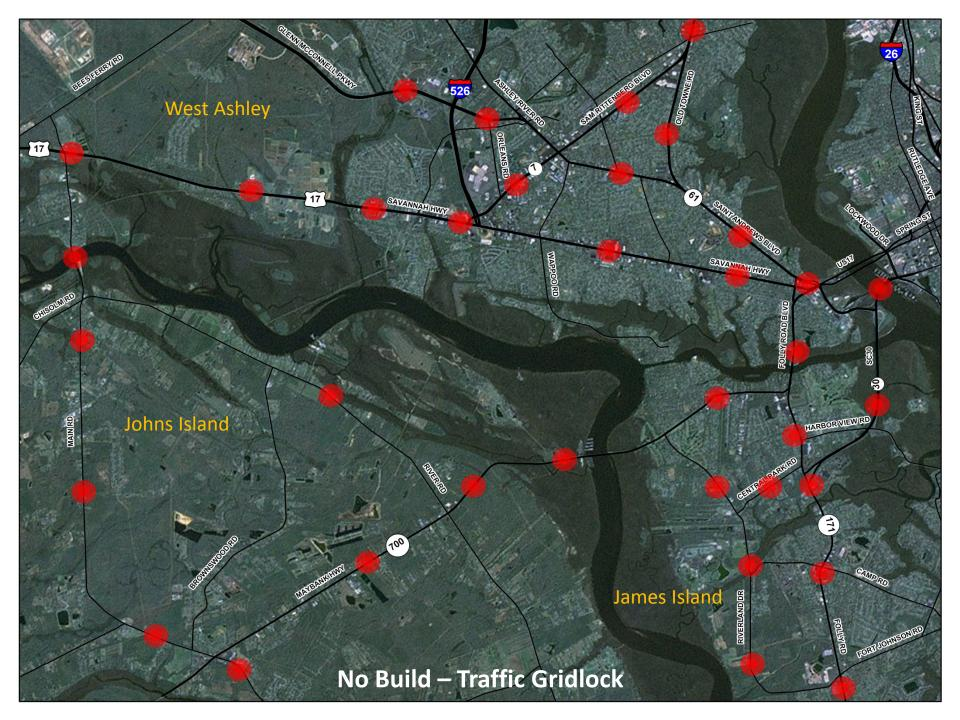


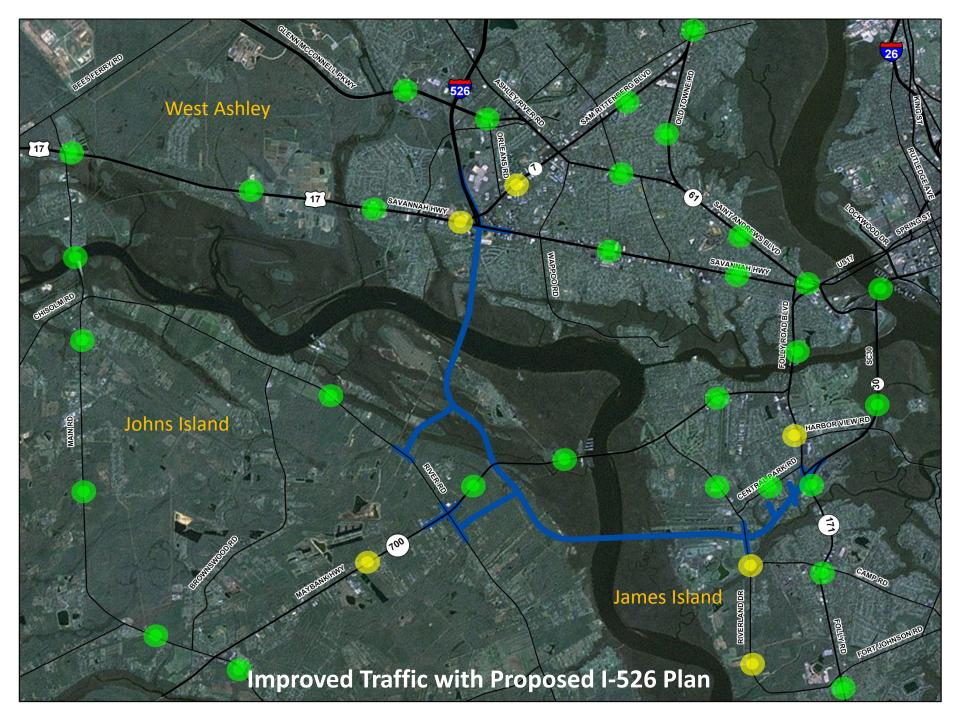
If I-526 is NOT built what are the impacts to local roads?

- ✤ Folly Road will be worse than pre-James Island Connector.
- Savannah Highway will become a parking lot.
- Maybank Highway will become gridlocked due to the amount of traffic and inability to get to Folly Road.
- Main Road will double in traffic and will not allow people to get off of Johns Island.
- * Wesley Drive will become completely impassable.









How much time will be saved by drivers in the Charleston region when I-526 is completed?

- West Ashley up to 2,236 hours per day
- Johns Island up to 4,310 hours per day
- James Island up to 1,276 hours per day



The proposed I-526 plan will significantly reduce the number of vehicle miles travelled, vehicle hours travelled, and vehicle delay in the region.

Projected Daily Reductions:

- * 113,583 less miles travelled
- ✤ 8,185 less hours travelled
- ✤ 5,795 less hours of delay



Proposed I-526 Plan – Cost Estimate

Proposed I-526 Plan (2009 DEIS Estimate)

\$489 million

Proposed I-526 Plan (2012 Updated Estimate)
\$532 million

Proposed I-526 Plan Modified for FEIS (2012 Estimate)
\$555.7 million



Why should I-526 be completed now?

- The money is available to us now and if it is not used it will go away immediately.
- * The right-of-way costs will increase as property is developed.
- The cost of construction will continue to rise beyond our region's financial capability.
- The Draft EIS recommends this plan to avoid creating a massive gridlock in our communities.
- The Federal Highway Administration required poll results indicated overwhelming support from the public (72%).





Partnership Plan

- The I-526 project will be completed as described and recommended in the SCDOT draft Environmental Impact Statement with modifications:
 - Overpasses at Folly Road and Up on the Hill Road
- If funding is available within the \$558 million, grade separated intersections will be built at Connectors A and B. The City will seek additional funding if necessary from State and Federal sources.
- All aspects of project design and completion will be approached as a partnership between County and City.



Partnership Plan

- County Council will receive regular updates based on a schedule set by the County Administrator and/or Chair of County Council.
- Naming of segments of the project will be determined by the County in conjunction with State and Federal authorities.
- Signs identifying the project will acknowledge it as a partnership between the County and the City.
- Public events associated with the project such as groundbreakings, ribbon cuttings, etc. will be coordinated with the County.



Next Steps for I-526 Completion

- * SCDOT completion of EIS.
- * Federal Wetlands Permit.
- * State Water Quality Permit.
- * State Coastal Zone Management Permit.
- * Apply for Federal Permits from Federal Highway Administration and the U.S. Army Corps of Engineers.
- * Defend potential lawsuits.



Next Steps for I-526 Completion

- * Right-of-way acquisition possible condemnations.
- Request and authorize additional funding from SIB beyond the \$99 million previously authorized by the SIB.
- * Approval of construction contracts.
- Management of construction impacts





-526/US=17 Interchange

Connector A

Johns Island

Maybank Highway

526

I-526 Proposed Plan

Savannah Highway

Stono River

Maybank Highway

State Hwy 171 intersection

James Island



Harborview Road

Ashley River

The second se

ST SLOP

Mar .

un there





ConnectorB

